

# Welcome to the **Chiltern Ridge Winter 50K**

Thanks for entering, we are really looking forward to seeing you on race day.

The key details are all listed within this document, if you have any questions please email us at hello@runawayracing.com.

Race website



# 1. Overview

The race takes place on Saturday 16th November 2024, starting at 0800.

finishing at our Berkhamsted Cricket Club.

The run follows a looped route, starting and

footpaths throughout.

The total distance is **50.5K** and follows public

There is a total elevation gain of **800m**.

## Berkhamsted Cricket Club, Castle Hill

Start/Finish

HP4 1HE

Please note there is no parking at this location

Google Maps



2. Getting there



# **Parking**

venue. Please park in one of the following car parks:

Berkhamsted Station - £10, 500m walk

There is no parking directly at the event

- 2. Lower Kings Road £4, 850m walk (Floor 4-7 for all day parking)
- 3. St John Wells Lane £4, 1km walk
- Once you are parked, please walk to:

Berkhamsted Cricket Club, Castle Hill, HP4 1HE

### Berkhamsted Train Station is a 500m walk from the event venue.

0630

0740

We recommend checking train times via thetrainline.com

**Arriving by train** 

### Please arrive at the event in plenty of time to register.

3. Event timings

Registration opens at **0630** and will close at

**0740.** You will be given your bib and timing

chip. Safety pins will be provided.

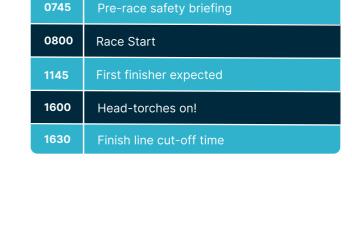
### **Bag Drop** Bags and jackets can be dropped off at registration and will be kept indoors for

the duration of the run.

**On-route Cutoffs** 

limit, you must depart the following

In order to complete the run in the 8.5-hour



Event base & registration opens

Registration closes

### checkpoint locations by the times listed. We will enforce a strict cut-off at CP3 for

the safety of the runners and our marshalling teams.

4. Route information

Our route is 50.5km with ~800m of elevation

The route is available to download as a GPX or

You **must** have the route on your phone or watch

via Garmin, OS Maps & Google.

as a back up to our signage.

gain.

Route details

**Route Downloads** 

Important note - The route is open to the public, please be respectful to all trail users

and be careful not to drop any litter.

Checkpoints

**Drinks -** Water, Coke, electrolyte mix Fuel - Gels, flapjacks, sweets, fruit, crisps CP1 - Aldbury Playing Field (18km)

CP2 - Boswells Farm, Wendover (30.8km) **CP3 - Wigginton Playing Field (41.2km)** 

a mixture of fluids and nutrition, such as:

There are **three checkpoints** on the route, these will contain

Mandatory kit

You must carry the follow items at all times during the race. Time penalties will be applied

to anyone not carrying the correct gear.

Mobile phone (emergency number saved)

烤 Following the route

**CP1 - Aldbury (18km) -** 11:00

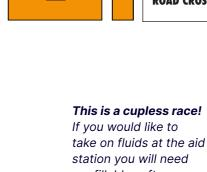
**CP2 - Boswells Farm (30.8km) - 1310** 

**CP3 - Wiggington (41.2km) - 1455** 

ROAD CROSSING **WRONG WAY** 

The route will be signposted and marshalled in

several locations. An example of our signage is below.



bottle.



We do not allow the following on route

No pacers or cyclists

No Dogs Allowed



**WRONG WAY** 

5. During the race

# **Emergency info**

To contact the event director or medical team, please use the following phone number:

Spectators welcome Spectators are welcome to support runners along the route and at the start/finish. See our

# Please note there is no vehicle access to CP2. **Spectator Guide**



**Photos** 

### 07874 947339 GPX of the route via your watch or phone Refillable water/hydration system (0.5L min)

- Warm hat & gloves spectator guide for suggestions of where to go. Additional long sleeve layer (kept dry in bag)

· Cash or bank card

Reusable cup (recommended)

Waterproof jacket

· Head torch

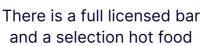
A selection of race photos will be available for free download 24-48 hours after the event.







immediately after the race at runawayracing.com



Refreshments

6. Post Race

and a selection hot food available at the cricket club.

